

#### HARNETT/JOHNSTON COUNTY UTILITY COORDINATION COMMITTEE

#### Minutes of April 17, 2018

#### Meeting held at Sherry's Bakery 122 N Wilson Avenue Dunn, NC 28334

#### **Members present**:

Ann Rushing	NC811
Kevin Smith	NC811
Andrew Smith	SREMC
Kacey Johnson	SREMC
David Larson	SREMC
Kevin Hall	SREMC
David Akers	SREMC

Jeanelle Holland RLT & Associates, Inc.
Larry Priest Piedmont Natural Gas
Linda Scharf Byers Piedmont Natural Gas

Joe FlynnLee ElectricalRichard StancilLee Electrical

David Beaman NCDOT

#### **Projects:**

**SREMC** –project on Elliott Bridge Road in Harnett County, transmission pole project on Shaw Pond Road in Bentonville, conversion on Morgan Road in Benson.

**RLT** – Sewer project in western Harnett County, Anderson Creek.

**PNG** –Distribution maintenance project on Spring Branch Road in Dunn, also in Buies Creek and Erwin. Project on Hwy 42 from Buffalo Road to Glen Laurel Road in late summer or early fall.

**NCDOT** – 4 or 5 small bridge project in Johnston County, several other project that are attached to these minutes.

#### **Discussion**

Kevin Smith, our new NC811 Liaison, presented the NC811 report. Locate requests for Harnett County were up 13.1% from last year and in Johnston County they were up 18.5%. Lillington had the most tickets in Harnett County and Clayton had the most in Johnston County. He also mentioned that about 64% of locate tickets were submitted via Remote Ticket Entry. Kevin discussed Emergency locates and explained that while the hope is for a speedy response, the responders by law still have the required 3 days to respond. April 22<sup>nd</sup> through April 28<sup>th</sup> is Locator Safety Awareness Week, please let the locators you come in contact with know how much you appreciate the difficult job they do. Kevin shared that Ingles is helping spread the 811 message through their circulars, stickers on plants, banners at their garden centers, the Ingles Table magazine and in store radio ads. NC811 has an opportunity for you to win prizes by going to safedigging me in the month of April and playing to win. Home Depot and Lowes are also spreading the 811 message by putting safe digging information on tree wraps. The full NC811 report is attached to these minutes.

It was asked if anyone had any issues contacting Aqua NC or having them locate lines, Ann with NC811 said that she can get us a local contact to call when needed. She also mentioned that if you go to the Damage Notification page on the NC811 app you can get contact information for members.

Andrew adjourned the meeting and thanked everyone in attendance.

**NEXT MEETING:** May 15, 2018 at Sherry's Bakery in Dunn

County	TIP	Description	R/W Date	Let Date
Divisionwide	R-9999D	Division 4 Environmental Mitigation & Minimization		06/2019
Edgecombe	80036	Edgecombe Community College - Construct 3050' access road from off of NC 111		
Edgecombe	80001	Grade and Pave Sunset Avenue Extension in Tarboro Located off US 64 Alt (Western Blvd.) 850 feet south of the bridge over SR 1212.	09/2015	02/2018
Edgecombe	U-4762	SR 1250 (SPRINGFIELD RD.) FROM US 64 ALTERNATE TO SR 1243 (LEGGETT RD.)	09/2016	03/2018
Edgecombe	B-4932	REPLACE BRIDGE 28 OVER TAR RIVER ON NC 42	03/2017	03/2018
EDGECOMBE	P-5711A	CSX A LINE INTERMODAL TERMINAL THIS PROJECT IS CREATED PERTHE DRAFT 2017 STIP. IT IS SUBJECT TO APPROVAL BY THE BOARD OF TRANSPORTATION.	07/2017	03/2018
Edgecombe	B-320045	Bridge 320045 on SR 1428 over White Oak Swamp	10/2016	04/2018
Edgecombe	B-320067	320067 Bridge Replacement on SR1109 over Otter Creek	09/2017	04/2018
Edgecombe	R-5868	New Route, SR 1252 (Dunbar Rd. to SR 1225 (Kingsboro Rd.) 2 lane road to serve Kingsboro Megasite		05/2018
Edgecombe	B-320086	320086 Bridge Replacement on US64 Alt. over Penders Mill Run	10/2017	06/2018
Edgecombe	B-320113	320113 Bridge Replacement on SR1102 over Otter Creek	09/2017	06/2018
Edgecombe	P-5711C	CSX A LINE HIGHWAY IMPROVEMENTS	12/2017	06/2018
Edgecombe	B-320047	320047 Bridge Replacement on SR1506 over Deep Creek	10/2017	06/2018
EDGECOMBE	W-5601DN	NC 111 / 122 BETWEEN 0.18 MILE SOUTH OF SR 1006 (BULLOCK SCHOOL ROAD) AND 0.32 MILE NORTH OF SR 1006 (BULLOCK SCHOOL ROAD), A LENGTH OF 0.5 MILE SAFETY IMPROVEMENTS	03/2018	10/2018
Edgecombe	B-320054	BRIDGE REPLACEMENT ON SR 1243 OVER TAR RIVER	10/2018	04/2020
Edgecombe	B-320064	Replace Bridge 320064 on SR 1126 over Town Creek	10/2018	04/2020
Edgecombe	B-5655	BRIDGE 11 OVER TOWN CREEK ON NC 111/NC 122	10/2019	10/202
EDGECOMBE	B-4931	REPLACE BRIDGE 22 OVER TOWN CREEK ON US 258	07/2020	07/202
EDGECOMBE	B-5671	REPLACE BRIDGE 87 OVER SWIFT CREEK ON NC 97	10/2021	10/202
EDGECOMBE	B-4933	BRIDGE 80 AND BRIDGE 49 OVERFLOW OVER TAR RIVER ON NC 33	05/2021	05/202
EDGECOMBE	EB-5731	ROCKY MOUNT - COWLICK TRAIL FROM SR 1243 (LEGGETT RD.) TO HOLLY ST. PARK	10/2023	10/202
Edgecombe	U-4424	NC 111 (WILSON STREET) - US 64 ALTERNATE (WESTERN BOULEVARD) TO NC 122 (MCNAIR ROAD). WIDEN TO THREE LANES.	07/2019	01/2020
Edgecombe	B-5952	Replace bridge 51 over Tar River on NC 97		01/202
EDGECOMBE	EB-5854	TAR RIVER TRAIL EXTENSION, STITH PARK TO SMITHFIELD ROAD EXTEND TRAIL	07/2026	07/202
Halifax	80075	US 158 at I-95 construct turn lanes between ramps, sidewalks (Year 2)		
Halifax	4C.042076	Road in Lake Shore Subdivision - Upgrade to standard.		03/2018
Halifax	80048	Littleton - Replace Guardrail along US 158		04/201
Halifax	B-410083	410083 Bridge Replacement on SR1600 over Quankey Creek	08/2017	05/201
Halifax	R-5784BA	Roanoke Rapids - CURB RAMP UPGRADE; CONSTRUCT ADA RAMPS AT VARIOUS LOCATIONS (AMERICANS WITH DISABILITIES ACT)		06/2018
Halifax	R-3822	NEW ROUTE ALONG I-95 FROM JUST SOUTH OF PROPOSED BRIDGE AT CHOCKOYOTTE CREEK TO NC 125	01/2018	06/2018
Halifax	B-410185	410185 Bridge Replacement on SR1616 over Marsh Swamp	08/2017	06/2018

Page 1		

County	TIP	Description  NC 125 FROM 1 OF TO OLD FARM RD	R/W Date	Let Date
Halifax Halifax	U-5725	NC 125 FROM 1-95 TO OLD FARM RD.	03/2018	07/2018
нашах	B-412111	non NBIS pipe H2111 on SR 1001 over Butterwood Creek	-	10/2018
HALIFAX	Y-5500DB	RAILWAY-HIGHWAY GRADE CROSSING SAFETY PROJECT- MUNICIPAL CROSSING CLOSURE AT THE INTERSECTION OF CAROLINA AVENUE AND THECSX TRANSPORTATION TRACKS IN WELDON; CROSSING # 629 652L	01/1900	12/2018
Halifax	Z-5700DB	Rail-Highway Crossing Safety Project SR 1641 (County Club Rd.) near Weldon		06/2019
Halifax	B-5662	REPLACE BRIDGE 93 OVER CONOCONNARA SWAMP ON NC 561	10/2019	10/2020
Halifax	I-5932	I-95 - SOUTH OF NC 481 (MILEMARKER 153.2) TO NORTHAMPTON COUNTY LINE (MILEMARKER 173.9). PAVEMENT REHABILITATION.	01/1900	10/2023
Halifax	EB-5843	Roanoke Rapids - EAST 10TH STREET, CONSTRUCT		10/2024
Halifax	SS-4904BS	US 158 (Julian Allsbrook Hwy) at SR 1745/1752 (Old Farm Road). Extend SB right turn lane on SR 1752 to develop a 5-lane section w/ center left turn lane. Upgrade signal to include a dual left turn from NB SR 1754 onto WB US 158.		12/2099
Johnston	80072	SR 1550 (Winston Rd. at SR 1551 (Guy Rd.) improve intersection & install WB turn lane on Guy Rd. (Year 1,2)		
Johnston	80073	SR 2519 (Braswell Rd.)/SR 2525 (Ormond Rd.) at SR 2523 (Bakers Chapel Ch.Rd.) split intersection and relaign of offset (Year 2)		
Johnston	80074	US 70 Bus & Shotwell Rd. (SR 1553) Construct turn lanes (Year 1)		
Johnston	80052	SR 1003 - Extend turn lane on Buffalo Rd. at Booker Dairy		
Johnston	80082	Rd.  Extension of Johnston Pkwy Rd. (SR 2390) to access asphlat plant		
Johnston	80083	Princeton - Installation of drinage along S@ 2534 & SR 2532		
Johnston	SS-4904EL	SR 1003 (Buffalo Rd.) between North St, to US 70 EB ramps. Curve & Shoulder improvements		
JOHNSTON	W-5704C	SR 1551 (GUY ROAD)AT SR1552 (AMELIA CHURCH ROAD) Upgrade traffic signal	01/1900	10/2017
JOHNSTON	W-5601BW	NC 42 AT SR 1525 (CORNWALLIS ROAD); Construct a right turn lane on southbound SR 1525 at NC 42 and appropriate signal revisions	04/2016	11/2017
Johnston	80030	Install traffic signal at the intersection of Barber Mill Road (SR 1555) and Cleveland Road (SR1010)	03/2017	12/2017
Johnston	U-5999	Kellie Drive - NORTH OF SR 1923 (BOOKER DAIRY ROAD) TO SR 1003 (BUFFALO ROAD). CONSTRUCT ROADWAY ON NEW LOCATION.	12/2017	01/2018
JOHNSTON	U-3334B	SMITHFIELD - SR 1923 EXTENSION (BOOKER DAIRY RD.) FROM SR 1003 BUFFALO RD. TO US 301(BRIGHTLEAF	06/2016	01/2018
JOHNSTON	W-5601BV	BOULEVARD)  NC 39 AT NC 42. SAFETY IMPROVEMENTS	04/2017	01/2018
JOHNSTON	W-5601DP	SR 1003 (BUFFALO ROAD)BETWEEN SR 1702 (ARCHER LODGE ROAD) AND THE WAKE COUNTY LINE. (PORTION OF SECTION IS WITHIN ARCHERLODGE TOWN LIMITS, REMAINDER IN JOHNSTON COUNTY). SAFETY IMPROVEMENTS	09/2017	02/2018
Johnston	R-5817	NC 210 - SR 1162 (BLACK CREEK ROAD). ADD TURN LANES.	12/2017	03/2018
Johnston	W-5204E	SR 1524 (OLD DRUG STORE RD.) FROM FAWN HILL COURT TO NC 50	09/2016	03/2018

County	TIP	Description	R/W Date	Let Date
Johnston	R-5722	SR 1913 (WILSON'S MILLS RD) FROM SR 1501 (SWIFT CREEK RD.)TO EAST OF SR 1908 (FIRE DEPARTMENT RD.)	10/2016	03/2018
Johnston	U-5795	SR 2302 (RICKS RD.) FROM US 70 TO US 301	01/2017	04/2018
JOHNSTON	W-5601DO	US 301 BETWEEN US 70 IN SELMA AND US 70 BUSINESS (MARKET STREET) IN SMITHFIELD, A LENGTH OF 2.64 MILES. SAFETY IMPROVEMENTS MP: 16.68 - 19.32	04/2017	04/2018
Johnston	W-5204D	NC 210 FROM SR 1309 (OLD FAIRGROUND RD.) TO NC 50 AND NC 210 WEST OF I-40 EASTBOUND RAMPS	09/2016	05/2018
Johnston	W-5204G	SR 1330 (POLENTA RD.) FROM SR 1010 (CLEVELAND RD.) TO SR 1514 (MCLEMORE RD.); SR 1330 (RALEIGH RD.) FROM SR 1510 (SONNY RD.) TO SR 1514 (MCLEMORE RD.), AND NORTH ALONG SR 1514 (MCLEMORE RD.) TO SR 3162 (LASSITER FARM RD.)	11/2017	05/2018
Johnston	R-5784BC	Selma, Smithfield, Clayton - CURB RAMP UPGRADE; CONSTRUCT ADA RAMPS AT VARIOUS LOCATIONS(AMERICANS WITH DISABILITIES ACT)		06/2018
JOHNSTON	W-5601BZ	SR 1720 (THANKSGIVING FIRE RD)BETWEEN APPROX. 0.1 MILE SOUTH AND APPROX 0.1 MILE NORTH OF SR 1943 (NEW CREECH RD); Improve superelevation and shoulders through curve and install guardrail at culvert south of SR 1943	06/2017	06/2018
JOHNSTON	W-5601HO	SR 1003 (BUFFALO ROAD) BETWEEN SR 1716 (LAKE WENDELL ROAD) AND SR 2638 (LAKE WENDELL ROAD); SAFETY IMPROVEMENTS	07/2017	07/2018
Johnston	R-3825B	NC 42 FROM EAST OF SR 1902 (ROCKY BRANCH RD) TO SR 1003 (BUFFALOE RD)	09/2016	08/2018
Johnston	SS-4904EA	NC 39 at SR 1934 (Old Beulah Rd)-Construct islands on approaches of SR 1934 to provide additional stop sign & square up traffic. Install pavement markings, upgrade signing & improve S/D in SW, NE & SE quadrants by removing vegetation.		10/2018
Johnston	B-500277	BRIDGE REPLACEMENT ON SR 1399 OVER POLECAT BRANCH	06/2018	04/2019
Johnston	I-4739	I-40 AT SR 1525 (CORNWALLIS RD. INTERCHANGE) IN THE VICINITY OF NC 42 *PROGRAMMED FOR PLANNING AND ENVIRONMENTAL STUDYONLY - IN PROGRESS*		04/2019
JOHNSTON	R-5718	SR 1003 (BUFFALO RD.) FROM US 70 TO SR 1934 (OLD BEULAH RD.)	07/2018	05/2019
Johnston	W-5600	US 70 FROM WEST OF SR 2565 (SADISCO ROAD) TO WEST OF SR 1915 (TURNAGE ROAD)	03/2018	09/2019
Johnston	B-500049	BRIDGE REPLACEMENT ON SR 1116 OVER JOHN K. SWAMP	06/2018	01/2020
Johnston	B-500068	BRIDGE REPLACEMENT ON SR 1153 OVER JUNIPER SWAMP	06/2018	01/2020
Johnston	W-5704G	SR 1525 (CORNWALLIS ROAD) AT ST 1526 (SHILOH ROAD/JOSEPHINE ROAD)	01/2019	01/2020
Johnston	I-5972	I-95 AT US 70 BUSINESS - UPGRADE INTERCHANGE	01/2019	07/2020
JOHNSTON	W-5601DR	SR 1700 (COVERED BRIDGE ROAD) BETWEEN 0.1 MILE EAST AND 0.1MILE WEST OF SR 1003 (BUFFALO ROAD) SAFETY IMPROVEMENTS MP: 6.600 - 6.860	08/2018	08/2020
JOHNSTON	W-5601DS	SR 1700 (COVERED BRIDGE ROAD) BETWEEN 0.1 MILE WEST OF SR 1703 (SOUTH MURPHY ROAD) AND 250' EAST OF SR 1702 (ARCHER LODGE ROAD) SAFETY IMPROVEMENTS MP: 6.390 - 6.600	08/2018	08/2020

County	TID	Doscription	P/W Data	Lot Data
<b>County</b> Johnston	<b>TIP</b> R-5722	SR 1913 (WILSON'S MILLS RD) FROM SR 1501 (SWIFT	<b>R/W Date</b> 10/2016	<b>Let Date</b> 03/2018
	U-5795	CREEK RD.)TO EAST OF SR 1908 (FIRE DEPARTMENT RD.)  SR 2302 (RICKS RD.) FROM US 70 TO US 301	01/2017	04/2018
Johnston	0-3793	US 301 BETWEEN US 70 IN SELMA AND US 70 BUSINESS	01/2017	04/2018
JOHNSTON	W-5601DO	(MARKET STREET) IN SMITHFIELD, A LENGTH OF 2.64 MILES. SAFETY IMPROVEMENTS MP: 16.68 - 19.32	04/2017	04/2018
Johnston	W-5204D	NC 210 FROM SR 1309 (OLD FAIRGROUND RD.) TO NC 50 AND NC 210 WEST OF I-40 EASTBOUND RAMPS	09/2016	05/2018
Johnston	W-5204G	SR 1330 (POLENTA RD.) FROM SR 1010 (CLEVELAND RD.) TO SR 1514 (MCLEMORE RD.); SR 1330 (RALEIGH RD.) FROM SR 1510 (SONNY RD.) TO SR 1514 (MCLEMORE RD.), AND NORTH ALONG SR 1514 (MCLEMORE RD.) TO SR 3162 (LASSITER FARM RD.)	11/2017	05/2018
Johnston	R-5784BC	Selma, Smithfield, Clayton - CURB RAMP UPGRADE; CONSTRUCT ADA RAMPS AT VARIOUS LOCATIONS(AMERICANS WITH DISABILITIES ACT)		06/2018
		SR 1720 (THANKSGIVING FIRE RD)BETWEEN APPROX. 0.1 MILE SOUTH AND APPROX 0.1 MILE NORTH OF SR 1943		
JOHNSTON	W-5601BZ	(NEW CREECH RD); Improve superelevation and shoulders through curve and install guardrail at culvert south of SR 1943	06/2017	06/2018
JOHNSTON	W-5601HO	SR 1003 (BUFFALO ROAD) BETWEEN SR 1716 (LAKE WENDELL ROAD) AND SR 2638 (LAKE WENDELL ROAD); SAFETY IMPROVEMENTS	07/2017	07/2018
Johnston	R-3825B	NC 42 FROM EAST OF SR 1902 (ROCKY BRANCH RD) TO SR 1003 (BUFFALOE RD)	09/2016	08/2018
Johnston	SS-4904EA	NC 39 at SR 1934 (Old Beulah Rd)-Construct islands on approaches of SR 1934 to provide additional stop sign & square up traffic. Install pavement markings, upgrade signing & improve S/D in SW, NE & SE quadrants by removing vegetation.		10/2018
Johnston	B-500277	BRIDGE REPLACEMENT ON SR 1399 OVER POLECAT BRANCH	06/2018	04/2019
Johnston	I-4739	I-40 AT SR 1525 (CORNWALLIS RD. INTERCHANGE) IN THE VICINITY OF NC 42 *PROGRAMMED FOR PLANNING AND ENVIRONMENTAL STUDYONLY - IN PROGRESS*		04/2019
JOHNSTON	R-5718	SR 1003 (BUFFALO RD.) FROM US 70 TO SR 1934 (OLD BEULAH RD.)	07/2018	05/2019
Johnston	W-5600	US 70 FROM WEST OF SR 2565 (SADISCO ROAD) TO WEST OF SR 1915 (TURNAGE ROAD)	03/2018	09/2019
Johnston	B-500049	BRIDGE REPLACEMENT ON SR 1116 OVER JOHN K. SWAMP	06/2018	01/2020
Johnston	B-500068	BRIDGE REPLACEMENT ON SR 1153 OVER JUNIPER SWAMP	06/2018	01/2020
Johnston	W-5704G	SR 1525 (CORNWALLIS ROAD) AT ST 1526 (SHILOH ROAD/JOSEPHINE ROAD)	01/2019	01/2020
Johnston	I-5972	I-95 AT US 70 BUSINESS - UPGRADE INTERCHANGE	01/2019	07/2020
JOHNSTON	W-5601DR	SR 1700 (COVERED BRIDGE ROAD) BETWEEN 0.1 MILE EAST AND 0.1MILE WEST OF SR 1003 (BUFFALO ROAD) SAFETY IMPROVEMENTS MP: 6.600 - 6.860	08/2018	08/2020
JOHNSTON	W-5601DS	SR 1700 (COVERED BRIDGE ROAD) BETWEEN 0.1 MILE WEST OF SR 1703 (SOUTH MURPHY ROAD) AND 250' EAST OF SR 1702 (ARCHER LODGE ROAD) SAFETY IMPROVEMENTS MP: 6.390 - 6.600	08/2018	08/2020

County	TIP	Description	R/W Date	Let Date
JOHNSTON	W-5704E	SR 1700(COVERED BRIDGE ROAD)BETWEEN 0.1 MILE WEST OF SR 2685(HELENA LANE) AND 0.1 MILE WEST OF SR 1703(MURPHREY ROAD), A LENGTH OF 0.95 MILE SAFETY IMPROVEMENTS	08/2018	08/2020
JOHNSTON	B-4937	REPLACE BRIDGES 118 & 119 OVER CSX RAILRD. ON I-95	10/2018	10/2020
JOHNSTON	R-3410A	NC 42, US 70 BYPASS TO US 70 BUSINESS, WIDEN TO MULTI-LANES	01/2021	01/2021
JOHNSTON	R-3410B	NC 42, FROM NC 50 TO US 70 BYPASS, WIDEN TO MULTI- LANES	01/2021	01/2021
Johnston	Z-5700DA	Four Oaks, Baker St. crossing. RR grade crossing improvements.		02/2023
Johnston	Z-5700DC	Four Oaks, SR 1377 (Church St.) crossing. RR grade		02/2023
Johnston	Z-5700DE	crossing improvements. Smithfield, SR 1007 (Brogden Rd.) crossing. RR grade		02/2023
	Z-5700DD	crossing improvements. Four Oaks, SR 1162 (Main St.) crossing. RR grade crossing		02/2023
Johnston	R-5795	improvements. US 70 - US 301 TO I-95. ACCESS MANAGEMENT.	06/2023	10/2024
Johnston	U-5726	US 301/NC 39/NC 96 FROM SR 1623 (BOOKER DAIRY RD.)	10/2022	10/2024
Johnston	U-5943	TO SR 2302 (RICKS RD.) CLAYTON SIGNAL SYSTEM.		01/2025
Johnston	U-5998	NC 42 - SR 1003 (BUFFALO ROAD) TO WILSON COUNTY LINE. MODERNIZE ROADWAY.	11/2023	01/2026
Johnston	U-5530LA	CLAYTON - NORTH O'NEIL STREET FOR SAM'S BRANCH GREENWAY	01/1900	12/2099
		PE AND NEPA FOR A GRADE SEPARATED CROSSING CLAYTON - NORTH O'NEIL STREET TO LEGEND PARK AT	04/4555	40/000
Johnston	U-5530LB	CITY ROAD	01/1900	12/2099
Johnston Johnston	3604.3.14 I-5974	Multiuse path - Four Oaks I-95 AT US 701 / NC 96 - CONSTRUCT INTERCHANGE	10/2025	12/2099 12/2099
	SS-4904EJ	NC 58 at SR 1004 (Taylor's Store Rd.)		,,
Nash	80069	SR 1004 (Taylor Store Rd.) & SR 1401 (Harrison Rd.) vegetation removal (Year 2)		
Nash	80070	SR 1004 (Taylor Store Rd.) & SR 1414 (Cedar Grove Sc. Loop Rd.) vegetation removal (Year 2)		
Nash	80071	SR 1544 Halifax Rd. at Kethc Pt. subdivision - construct		
Nash	80046	left turn lane (Year 2) Nash Community College: project consists of a connector access road on the campus of NCC.		
Nash	C-5548	ROCKY MOUNT - BENVENUE ST., TARBORO ST., FALLS RD., FRANKLIN ST., LEGETT RD., AND CHURCH ST.	01/1900	06/2017
Nash	SR-5001CC	Rocky Mount - Baskerville and Williford Elementary School		02/2018
Nash	80032	Realign Cross Street with US 64 Alt. to eliminate an offset	03/2017	02/2018
NASH	W-5601HN	intersection. I-95 AT SR 1544 (HALIFAX ROAD) OVERPASS, BRIDGE #	01/2018	
Nash	P-5711B	219 SAFETY IMPROVEMENTS CSX A LINE DOUBLE TRACK IMPROVEMENTS FROM	07/2017	03/2018
	17BPR.4	MILEPOST A105 TO A117  Bridge Rehabilitation of Nash bridge 94 in Rocky Mount	01/1900	04/2018
Nash		Construct 519 feet of sidewalk with 4 wheel chair ramps	01/1900	
Nash	80033	along Bishop Road near Wesleyan College		04/2018
NASH	W-5704D	NC 97 from NC 231 to NC 58 (14.7 miles). Install 6" wide thermo pavement markings and snowplowable markers. 4" temporary paint markings will need to be removed prior to installation.	01/1900	05/2018
Nash	B-630111	630111 Bridge Replacement on SR1704 over Sapony	08/2017	05/2018

County	TIP	Description	R/W Date	Let Date
NASH	R-5784AA	Spring Hope - CURB RAMP UPGRADE; CONSTRUCT ADA RAMPS AT VARIOUS LOCATIONS (AMERICANS WITH		06/2018
Nach	80040	DISABILITIES ACT)  Construct sidewalk and refuge island on NC 97 at		06/2018
Nash	80040	Ravenwood Drive in the City of Rocky Mount.  Nashville - CURB RAMP UPGRADE; CONSTRUCT ADA		06/2018
Nash	R-5784BB	RAMPS AT VARIOUS LOCATIONS (AMERICANS WITH DISABILITIES ACT)		06/2018
Nash	R-5784BD	CURB RAMP UPGRADE; CONSTRUCT ADA RAMPS AT VARIOUS LOCATIONS(AMERICANS WITH DISABILITIES		06/2018
Nash	41665.5C	ACT) Bridge 86 on SR 1002	08/2017	06/2018
	B-630140	Bridge 630140 on SR 1319 over Turkey Creek	05/2016	06/2018
Nash	C-5546	ROCKY MOUNT - BENVENUE RD. AT JEFFERYS RD.	01/1900	07/2018
Nash	80044	Construction of left and right turn lanes on NC 581 at the entrance of SNMS		09/2018
. 10311		the new teacher parking area at Southern Nash Middle School		03/2010
Nash	C-5549	ROCKY MOUNT - NASHVILLE RD. FROM RALEIGH RD., WINSTEAD AVE. AND RALEIGH ST.	01/1900	09/2019
Nash	U-5026	ROCKY MOUNT - I-95 AT SR 1770 (SUNSET AVE.)	09/2019	09/2019
Nash	U-5996	SR 1603 (OLD CARRIAGE ROAD) - GREEN HILLS ROAD TO US 64 BUSINESS (EASTERN AVENUE). ADD CENTER TURN LANE AND WIDEN US 64 BRIDGE OVER SR 1603.	09/2019	09/2019
Nash	R-5720	SR 1770 (EASTERN AVE.) FROM SR 1003 (RED OAK RD.) TO SR 1603 (OLD CARRIAGE RD.)	09/2019	09/2019
Nash	B-5980	Replace Bridge #203 over I-95 and upgrade Gold Rock interchange	09/2018	09/2019
NASH	EB-5711	US 64 BUSINESS (SUNSET AVE.) FROM SR 1836 (MAY DRIVE) TO US 301 BUSINESS NORTHBOUND (CHURCH ST.) INSTALL PEDESTRIAN SIGNALS	01/1900	10/2019
Nash	U-5947	NC 43 (BENVENUE ROAD) - US 64 BYPASS OFFRAMP. CONSTRUCT ROUNDABOUT.	01/2021	01/2022
NASH	EB-5761	NASHVILLE - US 301 BUSINESS (CHURCH ST.) FROM US 64 TO NC 97 (RALEIGH BOULEVARD) OVERPASS	10/2021	10/2022
Nash	1-5934	I-95 - SR 1770 (SUNSET AVENUE) (MILE MARKER 137.4) TO SR 1544 (NORTH HALIFAX ROAD) (MILEMARKER 142.1). PAVEMENT REHABILITATION.	01/1900	01/2023
Nash	I-5933	I-95 - WILSON COUNTY LINE (MILEMARKER 124.6) TO THE NORTH OF NC 97 (MILEMARKER 127.6). PAVEMENT REHABILITATION.	01/1900	10/2023
NASH	B-5670	REPLACE BRIDGE 29 OVER THE TAR RIVER ON US 64	10/2022	10/2023
NASH	U-5911	NC 48, FROM RED OAK/BATTLEBORO ROAD TO NC 4.	10/2022	10/2024
NASH	EB-5763	WIDEN TO MULTI-LANES ROCKY MOUNT - US 301 BUSINESS SB (FRANKLIN ST.) TO		10/2024
ПСНИ	LD-3/03	FALLS RD.	10/2023	10/2024
NASH	EB-5852	Nashville - SIXTH STREET / AVIATION AVENUE, BRAKE STREET /WASHINGTON STREET TO ALSTON STREET /CUDDINGTON LANE CONSTRUCT SIDEWALK		08/2025
Nash	U-2561C	NC 43 - SR 1613 (WOODRUFF AVENUE) TO I-95.	02/2024	01/2026
	B-5947	Replace bridge 91 over Tar River on US 581		01/2026
Nash	EB-5905	US 64 BUS (Thomas St.) Add Pedestrian Signals	03/2026	03/2027
orthampton	I-5931	Halifax County line to VA state line. Pavement Rehabilitation		08/2024
Wayne	SS-4904EK	US 117 at US 13 & SR 1927 (Genoa Rd) Turn lane revision; channelization	;	
Wayne	SS-4904FM	SR 1918 (Pecan Rd.) at SR 1972 (Genoa Rd.) All Way Stop		

County	TIP	Description	R/W Date	Let Date
Wayne	80054	City of Mt. Olive - NC 55 Road widening, center turn lane, shoulder construction		
Wayne	SS-4904EE	NC 55 at NC 403 and SR 1745 (Pineview Cemetery Rd). Improve skew angle by constructing islands to channelize approaches for stop conditions on NC 403 and SR 1745 at NC 55 and revise existing flasher to current standards.		
Wayne	W-5500	SR 1556 (WAYNE MEMORIAL DRIVE) FROM SR 1622 (WOODSIDE DRIVE) TO SR 1752 (SAULSTON-PATETOWN RD.)	03/2016	02/2018
WAYNE	Y-5500DA	PERMANENT CLOSURE OF MULBERRY STREET AT-GRADE CROSSING NS #735 305E, MP H128.51 AND SIGNALS AT BRYANT STREET AT-GRADE CROSSING NC #722 875E, MP EC 1.1 AND BAIN STREET NC #722 874X, MP EC 1.5 IN GOLDSBORO, WAYNE COUNTY ,NC		03/2018
Wayne	B-950053	BRIDGE REPLACEMENT ON SR 1343 OVER GREAT SWAMP	01/2018	03/2018
Wayne	B-950290	BRIDGE REPLACEMENT ON SR 1754 OVER BUCK MARSH SWAMP	01/2018	03/2018
WAYNE	W-5601BS	US 13 AT SR 1127 (HERRING ROAD); Improve superelevation through curve on US 13 on both sides of SR 1127, reduce skew angle of SR 1127 at US 13 and construct a left turn lane on southbound US 13 onto SR 1127	10/2016	03/2018
Wayne	80041	Reconfigure striping and signal timing at the intersection of NC 55 and US 117A in Mt.  Olive		04/2018
Wayne	SS-4904EH	US 70 at crossover east of SR 1326 (Claridge Nursery Road). Remove existing median crossover and extend eastbound right turn lane onto the service road.		04/2018
Wayne	B-950040	BRIDGE REPLACEMENT ON SR 1513 OVER IVY SWAMP	03/2018	05/2018
Wayne	R-5784A	Eureka - CURB RAMP UPGRADE; CONSTRUCT ADA RAMPS AT VARIOUS LOCATIONS (AMERICANS WITH DISABILITIES ACT)		06/2018
Wayne	U-5958	US 70 at SR 1719 (BESTON ROAD) - IMPROVE INTERSECTION	11/2017	06/2018
Wayne	B-950015	950015 Bridge Replacement on SR 1719 over Bear Creek	12/2018	06/2018
WAYNE	U-2714	US 117 ALTERNATE FROM US 70 BYPASS TO BELFAST	03/2017	08/2018
WAYNE	EB-5707	STONEY CREEK GREENWAY - US 70 BYPASS TO SR 1560 (ROYALL AVE.) CONSTRUCT 10-FOOT WIDE ASPHALT GREENWAY	01/1900	10/2018
WAYNE	B-950264	REPLACE BRIDGE 264 OVER THUNDER SWAMP ON SR 1117	08/2018	02/2019
Wayne	U-5994	SR 1556 (WAYNE MEMORIAL DRIVE) - LOCKHAVEN DRIVE TO COUNTRY DAY ROAD. CONSTRUCT ACCESS MANAGEMENT IMPROVEMENTS.	02/2018	06/2019
WAYNE	B-950093	REPLACE BRIDGE 93 OVER TOWN CREEK ON SR 1009	11/2018	06/2019
Wayne	U-5938	US 13 (Berkeley Blvd.) - SR 1003 (NEW HOPE ROAD). IMPROVE INTERSECTION.	08/2018	07/2019
Wayne	W-5704F	NC-581 BETWEEN SR 1317 (BUCK SWAMP ROAD) AND SR 1324 (NOR-AM ROAD)	01/2019	01/2020
WAYNE	B-950117	REPLACE BRIDGE 117 OVER NORTHEAST CAPE FEAR RIVER ON SR 1958 & SR 1502	12/2018	06/2020
WAYNE	B-950096	REPLACE BRIDGE 96 OVER THOROUGHFARE SWAMP ON SR 1006	12/2018	06/2020

County	TIP	Description	R/W Date	Let Date
Wayne	SS-4904DW	SR 1958 (Bennetts Bridge Rd) between Duplin CL and 0.27 mile N of Duplin CL, a length of 0.27 mile. Install G/R on bridge #117 and at drain pipe #E2213 610' N of bridge. Flatten curve and improve super between 0.17 and 0.27 mile north of bridge #117.	06/2019	06/2020
Wayne	U-5724	US 13 (BERKELEY BLVD) - REALIGNMENT OF SR 1709 (CENTRAL HEIGHTS RD.)	02/2018	07/2020
WAYNE	B-950045	REPLACE BRIDGE 45 OVER GREAT SWAMP ON SR 1353	12/2018	10/2020
WAYNE	U-3609B	GOLDSBORO - US 13 (BERKELEY BOULEVARD) FROM SR 1003 (NEW HOPE RD.) TO NORTH OF SR 1705 (HOOD SWAMP RD.)	03/2019	01/2021
WAYNE	B-4838	REPLACE BRIDGE 20 OVER THE CSX TRANSPORTATION RAILRD. TRACKS ON US 70	02/2019	02/2021
Wayne	U-4753	GOLDSBORO - SR 1556 (WAYNE MEMORIAL DRIVE) FROM SR 1003 (NEW HOPE RD.) TO PROPOSED US 70 BYPASS	01/2019	03/2021
WAYNE	U-4407	US 70 BUSINESS (ASH ST.) FROM SR 1579 (BERKLEY BLVD) TO US 70 BYPASS	06/2019	06/2021
WAYNE	U-5882	US 13, SR 1705 (HOOD SWAMP ROAD) TO SR 1572 (SAULSTON ROAD)WIDEN TO MULTI-LANES	07/2019	07/2021
Wayne	R-5829	US 70 - US 70 BYPASS TO SR 1229 (LUBE SMITH ROAD). UPGRADE TO FREEWAY STANDARDS.	01/2023	01/2023
Wayne	EB-5849	Goldsboro - HERMAN STREET, ROYALL AVENUE TO BEECH STREET. CONSTRUCT SIDEWALK ON BOTH SIDES		10/2024
Wayne	EB-5850	Goldsboro - BERKELEY BOULEVARD, ASH STREET TO ELM STREET. CONSTRUCT SIDEWALK ON EAST SIDE		10/2024
Wayne	R-5818	US 117 - SR 1144 (LEE'S COUNTRY CLUB ROAD) TO SR 1147 (OLD SMITH CHAPEL ROAD). CONSTRUCT NEW ROUTE AND INTERCHANGE.	10/2023	07/2025
Wayne	R-5853	US 13 from SR 1572 (Saulston Rd.) to SR 1700 (Rodell Barrow Rd.)	01/2024	01/2026
Wayne	U-5997	SR 2075 (WEST ASH STREET) - US 117/I-795 TO VIRGINIA STREET. WIDEN TO MULTI-LANES.	10/2025	01/2027
WAYNE	EB-5851	SPENCE AVENUE, EXISTING US 70 BYPASS TO US 70 BUSINESS (ASHSTREET) CONSTRUCT SIDEWALK ON BOTH SIDES	06/2026	08/2027
WAYNE	U-3125	US 117 FROM NC 55 TO US 117 RELOCATION. UPGRADE TO FREEWAY, PART ON NEW LOCATION	10/2023	01/2030
Wilson	SS-4904ED	US 301 at SR 1169 (Radford Road) and SR 1649 (Little Rock Church Road). Signal upgrade including advance radar detection system on northbound and southbound US 301 approaches.	01/1900	09/2017
Wilson	I-5937	I-795 - WAYNE COUNTY TO SR 1645 (BLALOCK ROAD). PAVEMENT REHABILITATION.	01/1900	03/2018
Wilson	W-5204C	NC 42 FROM SR 1500 (BULLARD COURT) TO SR 1502 (TARTT'S MILLRD.)	09/2015	04/2018
Wilson	B-970016	BRIDGE REPLACEMENT ON SR 1632 OVER IVY SWAMP BRIDGE REPLACEMENT ON SR 1632 OVER IVY SWAMP	03/2018	05/2018
Wilson	B-970037	BRIDGE REPLACEMENT ON SR 1195 OVER BR. OF LITTLE BUFFALO	03/2018	05/2018
WILSON	W-5601DQ	US 264 ALTERNATE (RALEIGH ROAD PARKWAY) AT HAYES PLACE AND MEDIANCROSSOVER 900 FEET WEST OF LAMM ROAD SAFETY IMPROVEMENTS MP - 4.779 - 4.495	09/2017	05/2018
Wilson	B-970092	BRIDGE REPLACEMENT ON SR 1339 OVER TOWN SWAMP	03/2018	06/2018
Wilson	B-970096	BRIDGE REPLACEMENT ON SR 1400 OVER TRIBUTARY OF TOWN CREEK	03/2018	06/2018

		<u></u>		
County	TIP	Description SR 1958 (Bennetts Bridge Rd) between Duplin CL and	R/W Date	Let Date
Wayne	SS-4904DW	0.27 mile N of Duplin CL, a length of 0.27 mile. Install G/R on bridge #117 and at drain pipe #E2213 610' N of bridge. Flatten curve and improve super between 0.17 and 0.27 mile north of bridge #117.	06/2019	06/2020
Wayne	U-5724	US 13 (BERKELEY BLVD) - REALIGNMENT OF SR 1709 (CENTRAL HEIGHTS RD.)	02/2018	07/2020
WAYNE	B-950045	REPLACE BRIDGE 45 OVER GREAT SWAMP ON SR 1353	12/2018	10/2020
WAYNE	U-3609B	GOLDSBORO - US 13 (BERKELEY BOULEVARD) FROM SR 1003 (NEW HOPE RD.) TO NORTH OF SR 1705 (HOOD SWAMP RD.)	03/2019	01/2021
WAYNE	B-4838	REPLACE BRIDGE 20 OVER THE CSX TRANSPORTATION RAILRD. TRACKS ON US 70	02/2019	02/2021
Wayne	U-4753	GOLDSBORO - SR 1556 (WAYNE MEMORIAL DRIVE) FROM SR 1003 (NEW HOPE RD.) TO PROPOSED US 70 BYPASS	01/2019	03/2021
WAYNE	U-4407	US 70 BUSINESS (ASH ST.) FROM SR 1579 (BERKLEY BLVD) TO US 70 BYPASS	06/2019	06/2021
WAYNE	U-5882	US 13, SR 1705 (HOOD SWAMP ROAD) TO SR 1572 (SAULSTON ROAD)WIDEN TO MULTI-LANES	07/2019	07/2021
Wayne	R-5829	US 70 - US 70 BYPASS TO SR 1229 (LUBE SMITH ROAD). UPGRADE TO FREEWAY STANDARDS.	01/2023	01/2023
Wayne	EB-5849	Goldsboro - HERMAN STREET, ROYALL AVENUE TO BEECH STREET. CONSTRUCT SIDEWALK ON BOTH SIDES		10/2024
Wayne	EB-5850	Goldsboro - BERKELEY BOULEVARD, ASH STREET TO ELM STREET. CONSTRUCT SIDEWALK ON EAST SIDE		10/2024
Wayne	R-5818	US 117 - SR 1144 (LEE'S COUNTRY CLUB ROAD) TO SR 1147 (OLD SMITH CHAPEL ROAD). CONSTRUCT NEW	10/2023	07/2025
Wayne	R-5853	ROUTE AND INTERCHANGE. US 13 from SR 1572 (Saulston Rd.) to SR 1700 (Rodell	01/2024	01/2026
Wayne	U-5997	Barrow Rd.) SR 2075 (WEST ASH STREET) - US 117/I-795 TO VIRGINIA	10/2025	01/2027
WAYNE	EB-5851	STREET. WIDEN TO MULTI-LANES.  SPENCE AVENUE, EXISTING US 70 BYPASS TO US 70 BUSINESS (ASHSTREET) CONSTRUCT SIDEWALK ON BOTH	06/2026	08/2027
\A/A\/\!=	11 2425	SIDES US 117 FROM NC 55 TO US 117 RELOCATION. UPGRADE		
WAYNE	U-3125	TO FREEWAY, PART ON NEW LOCATION US 301 at SR 1169 (Radford Road) and SR 1649 (Little	10/2023	01/2030
Wilson	SS-4904ED	Rock Church Road). Signal upgrade including advance radar detection system on northbound and southbound US 301 approaches.	01/1900	09/2017
Wilson	I-5937	I-795 - WAYNE COUNTY TO SR 1645 (BLALOCK ROAD). PAVEMENT REHABILITATION.	01/1900	03/2018
Wilson	W-5204C	NC 42 FROM SR 1500 (BULLARD COURT) TO SR 1502 (TARTT'S MILLRD.)	09/2015	04/2018
Wilson	B-970016	BRIDGE REPLACEMENT ON SR 1632 OVER IVY SWAMP BRIDGE REPLACEMENT ON SR 1632 OVER IVY SWAMP	03/2018	05/2018
Wilson	B-970037	BRIDGE REPLACEMENT ON SR 1195 OVER BR. OF LITTLE BUFFALO	03/2018	05/2018
WILSON	W-5601DQ	US 264 ALTERNATE (RALEIGH ROAD PARKWAY) AT HAYES PLACE AND MEDIANCROSSOVER 900 FEET WEST OF LAMM ROAD SAFETY IMPROVEMENTS MP - 4.779 - 4.495	09/2017	05/2018
		BRIDGE REPLACEMENT ON SR 1339 OVER TOWN SWAMP	03/2018	06/2018
Wilson	B-970092			

County	TIP	Description	R/W Date	Let Date
Wilson	B-970091	BRIDGE REPLACEMENT ON SR 1339 OVER TRIBUTARY OF TOWN CREEK	03/2018	06/2018
Wilson	U-5794	SR 1309 (BLOOMERY RD.)/SR 1382 (PACKHOUSE RD.) FROM US 264 ALTERNATE TO NC 58	07/2018	06/2018
WILSON	I-5818	I-795 FROM US 264 to I-95	01/1900	10/2018
Wilson	B-970113	BRIDGE REPLACEMENT ON SR 1514 OVER WHITEOAK SWAMP	12/2018	01/2021
WILSON	B-5666	REPLACE BRIDGE 47 OVER SEABOARD COAST LINE RAILRD. ON US 117	10/2020	10/2022
Wilson	I-5936	I-95 - JOHNSTON COUNTY LINE (MILEMARKER 108.2) TO NORTH OF SR 1116 (GOVERNOR HUNT ROAD)(MILEMARKER 114.5). PAVEMENT REHABILITATION.	01/1900	01/2023
Wilson	U-5941	US 264 Alt. (Raleigh Rd. Parkway) - SR 1320 (AIRPORT BOULEVARD) TO EAST OF SR 1165 (FOREST HILLS ROAD). SAFETY IMPROVEMENTS.	12/2022	01/2025
Wilson	U-5945	WILSON SIGNAL SYSTEM.		01/2025
Wilson	U-6000	NC 58 - NC 42/SR 1516 (WARD BOULEVARD) TO SR 1165 (FOREST HILLS ROAD). WIDEN TO MULTI-LANES.	06/2025	01/2027

Page 8

## April is National Safe Digging Month





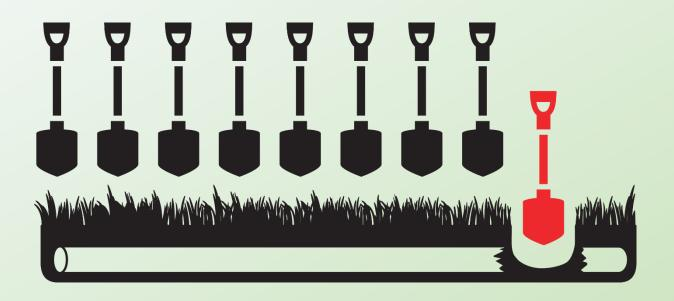


NC811 has a new Liaison working hard for you!

Kevin Smith
Piedmont Triad Region







## **Every9Minutes**

an underground utility is damaged because someone didn't call











## **Locate Requests & Transmissions**

#### Mar. 2018 vs 2017

#### **Year-to-Date**

#### **Tickets**

2018: 166,950

2017: 172,850

Difference: -3.41%

#### **Transmissions**

2018: 925,225

2017: 985,116

Difference: -6.08%

#### **Tickets**

2018: 468,868

2017: 467,520

Difference: +0.28%

#### **Transmissions**

2018: 2,615,430

2017: 2,642,462

Difference: -1.02%







2018 Stats Compared with 2017

	Type Ticket					
Harnett	3 HR	CNCL	NEW	RXMT	UPDT	Total Tickets
2017	108	14	1568	25	407	2122
2018	19	13	1343	32	297	1704
+/- Var	-82.4%	-7.1%	-14.3%	28.0%	-27.0%	-19.7%
				Locates p	er day	81



2018 Stats Compared with 2017

	Type Ticket					
Johnston	3 HR	CNCL	NEW	RXMT	UPDT	Total Tickets
2017	26	40	2402	39	557	3064
2018	46	25	2591	46	689	3397
+/- Var	76.9%	-37.5%	7.9%	17.9%	23.7%	10.9%
	T F FAIX NATIVATE A STORAGE AND A STORAGE AN	N/1 - 1// 1   V > 3   5   A/1   A/1		Locates p	er day	162



YTD stats compared with previous year

	Type Ticket					
Harnett	3 HR	CNCL	NEW	RXMT	UPDT	Total Tickets
2017	122	54	3222	67	795	4260
2018	48	48	3697	78	949	4820
+/- Var	-60.7%	-11.1%	14.7%	16.4%	19.4%	13.1%
Av. M. S. T. M. Z. Z. Z. M. S. Z.				Locates p	er day	77



YTD stats compared with previous year

		Type Ticket					
	Johnston	3 HR	CNCL	NEW	RXMT	UPDT	Total Tickets
	2017	76	106	6337	144	1529	8192
	2018	150	78	7317	173	1988	9706
	+/- Var	97.4%	-26.4%	15.5%	20.1%	30.0%	18.5%
V	ALVERT HER ALVERT AND THE				Locates p	er day	154

## **County Ticket Distribution**



County/Place	03 Mar
HARNETT	1704
ANDERSON CREEK	303
ANGIER	184
AVERASBORO	4
BARBECUE	21
BROADWAY	34
BUIES CREEK	36
BUNNLEVEL	33
CAPE FEAR	4
CHALYBEATE SPRINGS	12
COATS	70
COKESBURY	5
DUNCAN	11

DUNN	262
ERWIN	98
HARNETT	2
JOHNSONVILLE	17
KIPLING	15
LILLINGTON	502
OLIVIA	9
OVERHILLS	18
SPOUT SPRINGS	64

## **County Ticket Distribution**

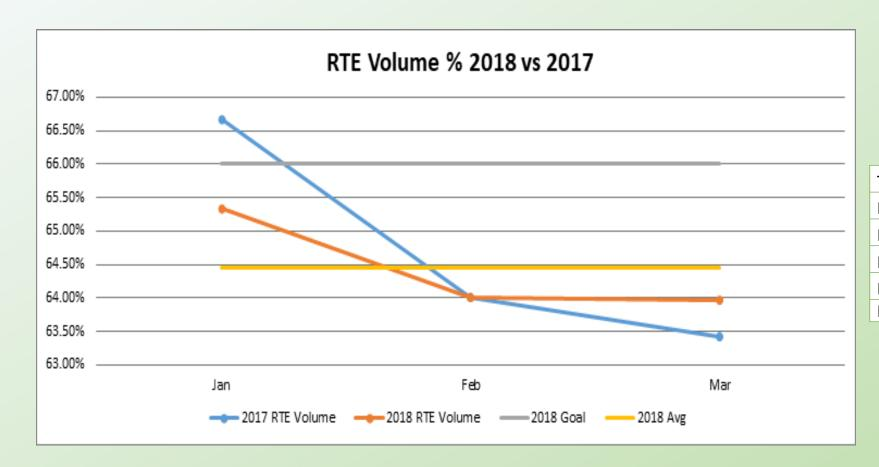


County/Place	03 Mar
JOHNSTON	3397
ARCHER LODGE	69
BENSON	335
BENTONVILLE	3
BEULAHTOWN	3
CASTLEHAVEN	1
CLAYTON	1695
COATS CROSSROADS	2
CORINTH HOLDERS	11
DRUG STORE	3
EDMONDSON	46
EMIT	6
FOUR OAKS	107
HARES CROSSROADS	1

2
130
119
10
25
5
35
46
298
287
3
51
68
36

## Remote Ticket Entry





Total Tkt Summary	166,950
In-House Tkt Summary	60,159
RTE Ticket Summary; incl. UL	106,791
RTE Ticket Summary; excl. UL	88,272
RTE % Volume; excl. UL	52.87%
RTE % Volume	63.97%



## 



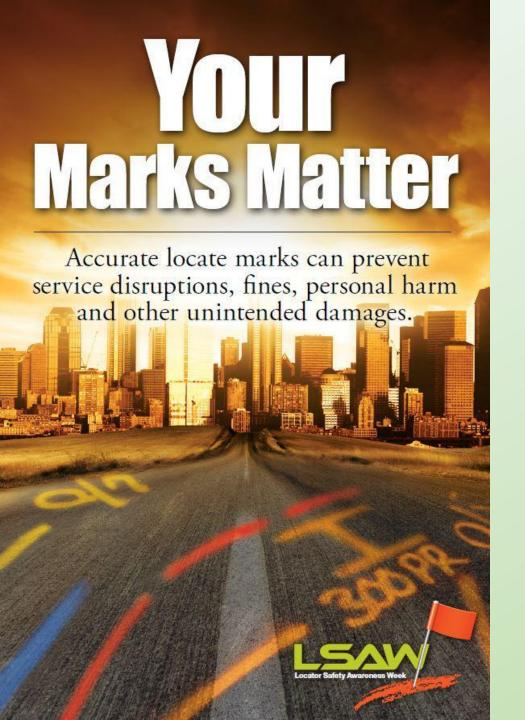
Name	#
HARNETT COUNTY PUBLIC UTILITIES	17
CITY OF DUNN	5
DUKE ENERGY count	2
MASTEC count	2
BASIC PLUMBING, INC.	1
CHARLES R UNDERWOOD INC	1
CHRISTOPHER TYLER	1
LORMAN INC	1
NCDOT count	1
PIEDMONT NATURAL GAS	1
STEADY HAULING INC	1
TOWN OF ANGIER	1
TOWN OF LILLINGTON	1
WELLONS CONSTRUCTION	1

## Top Creators of Emergency Locates Johnston



Name	#
TOWN OF SMITHFIELD	-
ANSCO & ASSOCIATES, LLC	6
PIEDMONT NATURAL GAS	4
DUKE ENERGY	3
JOHNSTON COUNTY PUBLIC UTILITIES	3
TOWN OF CLAYTON	3
MASTEC	2
THORNTONS PLUMBING	2
TOWN OF KENLY	2
GRAYLON DIXON PLUMBING	-
GS JENKINS PLUMBING	-
HARMONY NETWORK INC	-
HONEYCUTT LABEL WORKS LLC	-

1 1 1
1 1
1
1
1
1
1
1
1
1
1
1
1



#### Locator Safety Awareness Week April 22 – April 28

Established in 2014 by Infrastructure Resources and endorsed by Nulca, LSAW addresses the need to keep our locators safe on the job. Take the opportunity during this week to acknowledge the locators you work with and let them know how much you appreciate the difficult, challenging, and sometimes dangerous work they do protecting our underground utilities.

**#LSAW** 

# ingles W

- Over 3 Million circular inserts weekly in NC, SC & GA that will run weekly beginning in April - August
- Hanging baskets will be in all of their garden centers
- Banners for the garden centers
- Ingles Table Magazine
- In-store radio ads in all stores





# Gary the Gopher is BACK! SafeDigging.me



Over \$8,000 in prizes buried in virtual dirt you will not want to miss out on this game!

Play April 1st thru the 30th



We share the 811 message all the time, but it means so much more coming from you.

Create a link to nc811.org on your company website.

We provide everything your webmaster will need.

Visit <a href="https://www.nc811.org/share-nc811.html">www.nc811.org/share-nc811.html</a> for more





# Both Home Depot & Lowes are sharing the 811 safe digging information on their tree wraps

#811HomeDepot

#811Lowes















1018

April 20, 2018 Harrah's Cherokee, NC

**2018** 

July 20, 2018 Lake Lure, NC

For booking info, contact Tonya Hargraves: tonya@nc811.org

## 2018 State UCC Meetings





Wed., May 2nd, 2018 thru Fri, May 4, 2018
Harrah's Cherokee Casino Resort, 777 Casino Dr, Cherokee, NC

### NC Underground Damage Prevention Review Board Meetings

Located at: 2550 Operations Way, Raleigh, NC

- April 17, 2018 10am to 4pm
- July 17, 2018 10am to 4pm
- October 16, 2018 10am to 4pm



## NC811 Holiday Schedule

HOLIDAY	DATE	DAY OF WEEK
Memorial Day	May 28	Monday
Independence Day	July 4	Wednesday
Labor Day	September 3	Monday
*Veterans Day	November 12	Monday
Thanksgiving	November 22	Thursday
*Thanksgiving Day After	November 23	Friday
Christmas Eve & Christmas Day	December 24 & December 25	Monday / Tuesday
*Christmas Day After	December 26	Wednesday

All above holidays are excluded from the three working day notice.\* Denotes Observed Holidays. NC811 will be open to accept all locate requests on observed holidays. The observed holiday is excluded from the three working day notice as well.

#### NC811 EDUCATION DEPARTMENT













Thank you for your time and attention. You can get a PDF copy of this presentation on www.ncucc.org



Use the UCC Issues form to voice your concerns to both local and state level UCC meetings in North Carolina. Available on both the NCUCC website and the NC811 app.

